Southend-on-Sea

Southend Central Area Action Plan (SCAAP) Revised Proposed Submission

Schedule of Suggested Amendments

March 2017

The table below sets out the schedule of post-publication suggested amendments to the SCAAP Revised Proposed Submission document:

Ref	Page	Paragraph / Policy	Policy					
SA1	7	7	Amend paragraph as follows, add footnote and update numbering of all subsequent footnotes: It is also acknowledged that further work has been jointly undertaken to establish an objectively assessed need <sup>[4]</sup> , in terms of jobs and housing, for Southend and surrounding housing market area. This will be a key evidence document in the preparation of the Southend Local Plan, which will set out new long term growth targets replacing those of the adopted Southend Core Strategy, including a review of unimplemented development sites within the SCAAP.	To clarify with which local authority partners the jointly undertaken study of objectively assessed need has been undertaken with.	Mr Ron Woodley (BERA) Rep No. 2578			
SA2	8	Context and Issues for the Southend Central Area (e)	Amend (e) as follows: e. <b>Tourism, Culture, Leisure and Recreation</b> - Southend has a vibrant offer in terms of leisure, tourism and cultural facilities, enhanced in recent years by a number of successful new developments in the town centre and central seafront area. However, there is opportunity to further maximise Southend's potential as a visitor destination and resort, particularly in terms of the evening economy and through encouraging overnight and longer stays by building on the resort's success as a day visitor destination, and by creating a positive experience of the central area for visitors.	To clarify and emphasise the important role of day visitors to the local economy.	RPS Planning & Development (Mr Nick Laister) on behalf of Stockvale Group Rep. No. 2832 Mr Michael Thwaites			
SA3	14	32	Amend paragraph as follows: The SCAAP establishes Policy Areas which, to varying extents, take on a new mixed-use sustainable character. Development within these Policy Areas will be appropriate to their context, either seeking to strengthen the existing competitive advantage of current uses, encourage a greater mix of uses or defining new roles, <u>whilst protecting and enhancing its heritage assets</u> , contributing to the regeneration of the identified opportunity sites as well as Southend Central Area as a whole.	To recognise the importance of the local historic environment in terms of its ability to influence future development.	Rep. No.2534 Milton Conservation Society (Mr Andy Atkinson) Rep No. 2477			
SA4	17	43	Amend paragraph as follows: The retail sector is crucial to the health of the local economy in terms of its attraction to visitors, business and investment. The changing nature of the 'High Street, facing competition from internet shopping, out- of-town retail parks and neighbouring centres, has impacted the level of trading in the Town Centre, and	To emphasise the need to upgrade retail provision and	Mr Ron Woodley (BERA) Rep No. 2581			

Ref	Page	Paragraph / Policy		Suggested Amendment			Justification	In response to (reference)		
			the quality of provision. There is consequ				to highlight the importance of			
				and function to possibly further include other complimentary uses. <u>The effective promotion and</u> marketing of the town centre to potential new investors will be crucial to this process.						
			marketing of the town centre to potentia	il new investors will be crucia	at to this process.		promotion and			
							marketing in			
C A F	10	48	Amond paragraph as follows				this process.	DDC Dianning 9		
SA5	18	48	Amend paragraph as follows:	uthand's town controlis norr	and cular and wall ca	nacted to the	To emphasise the role of	RPS Planning &		
			It is also important to understand that So					Development		
			central seafront area. The central seafron				tourism in the	(Mr Nick Laister) on behalf of		
			right, comprising a range of tourism and	_			central seafront area.			
			wider multifunctional Central Area within	i southend that offers a uniq	ue and diverse visitor/	snopper	searront area.	Stockvale Group		
			experience.					Rep. No. 2838		
SA6	21	Policy DS1.2	Amend Policy DS1.2 as follows:				To highlight the	Mr Ron		
			New retail development should be well in	ntegrated and closely linked	with the Town Centre	Primary	importance of	Woodley (BERA)		
			Shopping Area, as defined on the Policies	Map, in terms of proximity,	continuity of function	and ease of	promotion and	Rep No. 2581		
			access. The Council will promote the tow	n centre in seeking to upgrad	de and diversify its offe	<u>r.</u>	marketing.			
SA7	23	58	Amend 3 <sup>rd</sup> sentence of paragraph as follo	ows:			To emphasise	RPS Planning &		
				While tourism remains a central pillar of	Southend's employment bas	e and has potential for	<u>growth</u> , the	the potential	Development	
				creative and cultural sectors, aviation and	d medical technologies are a	ll growing and <u>also</u> offe	er further	for growth in	(Mr Nick Laister)	
			potential for growth in the future.				the local	on behalf of		
							tourism	Stockvale Group		
							economy	Rep. No. 2839		
SA8	25	72	Amend paragraph as follows:				Factual update	Southend		
			The Core Strategy requires at least 2,474	<sup>[9]</sup> net additional new dwellin	igs to be provided with	in Southend	to reflect AMR	Borough Council		
			Central Area during the period from 2002	L to 2021. According to the S	outhend Annual Monit	oring Report	2016.	<ul> <li>– factual update</li> </ul>		
			(AMR), between 2001 and 2016, 1,087 dv	-				to reflect AMR		
			additional 1,732 net dwellings have been					2016.		
			planning permission as of 1 April 2016. A	further 434 425 dwellings ha	ave been identified by	outstanding				
			planning permissions located outside of t	planning permissions located outside of the opportunity sites and are predicted to be delivered by 2021,						
			see table 1 below.							
SA9	26	Table 1	Amends Table 1 as follows:				Factual update	Southend		
			Table 1: The Scale of new Residential	Development to be delivere	d by 2021		to reflect AMR	Borough Council		
				Net additional dwellings	Other committed		2016.	<ul> <li>– factual update</li> </ul>		
			SCAAP Policy Area	identified in		Total		to reflect AMR		
			SCAAP PUILLY Ared	Opportunity Sites	at 1 April 2016	Total		2016.		
				(of which committed)	(net)					
			PA1: High Street	n/a	171	171				

Ref	Page	Paragraph / Policy		Suggested Amendment			Justification	In response to (reference)
			PA2: London Road	n/a	1	1		
			PA3: Elmer Square	0	73	73		
			PA4: Queensway	380 (8)	0	380		
			PA5: Warrior Square	n/a	16	16		
			PA6: Clifftown	n/a	<del>57</del> <u>48</u>	<del>57</del> <u>48</u>		
			PA7: Tylers	150	4	154		
			CS1: Central Seafront	278 (278)	4	282		
			PA8: Victoria Gateway Neighbourhood	782 (662)	39	821		
			PA9: Sutton Gateway Neighbourhood	142 (92)	69	211		
			TOTAL	1,732 (1,040)	4 <del>3</del> 4 <u>425</u>	<del>2,166</del> <u>2,157</u>		
SA10 SA11	28	84	Committed = with planning permission or priceAmend paragraph as follows:This Plan seeks to celebrate promoteheritage assets in a manner appropriate to all development proposals. Heritage assetreminder of the town's history and identieconomy and play a crucial role in the ideDM5: Southend-on-Sea's Historic Environ historic environment within the Borough.Amend paragraph as follows:	itage and to conserve and er to their significance, with the ts <u>contribute to the characte</u> <u>ty. They</u> are <u>also</u> an importan entity-making. Development ment sets out the local appr	emphasis on high qu r of the town and are nt component of the Management Docum	iality design in <u>e an important</u> tourist ent Policy	To clarify the term 'celebrate heritage' to emphasise the importance of heritage assets for the tourist economy and identity- making. To emphasise	Milton Conservation Society (Mr Andy Atkinson) Rep No. 2478 Milton
SA12	36	111	There are a number of Conservation Area contribute to its character and identity. T Clifftown, and Warrior Square. Each has i enhanced, and consideration given to the Amend first sentence of paragraph as foll To address this, the Essex and South Suffe	the role Conservation areas play in contributing to the character and identity of the area. To strengthen this section by	Conservation Society (Mr Andy Atkinson) Rep No. 2479 Mr Martin Barrell			
			Plan establishes an approach to hold the includes taking account of the effects of o	existing line of flood defence			including reference to the Thames Estuary 2100	(Environment Agency) Rep. No. 2611

Ref	Page	Paragraph / Policy	Suggested Amendment	Justification	In response to (reference)
				Plan.	
SA13	38	118	Amend paragraph as follows: SuDS should be designed in accordance with the National Standards for Sustainable Drainage Systems (December 2011) Non-statutory technical standards for sustainable drainage systems (2015) and guidance in the SuDS Manual (2007) (2015) published by Construction Industry Research and Information Association (CIRIA).	To update references.	Mr Martin Barrell (Environment Agency) Rep. No.2605
SA14	47 - 48	Map 4, Map 5	Update Map 4 and Map 5 to reflect key visitor car parks in Southend Central Area. Refer to Appendix A	To emphasise the key visitor car park only and to provide consistency with Policy DS5.2.b	Southend Borough Council
SA15	41	129	Insert after the first sentence of paragraph 129, the following: Improving signage will aid way-finding, promote ease of movement through Southend Central Area_ and should encourage more linked trips, highlighting linkages between the town centre and central seafront area, as well as between Southend Central Railway Station, Southend Victoria Railway Station and bus interchange, and the travel centre. <u>They will also aid drivers in finding the most appropriate car park for</u> <u>their journey purpose and inform them of the availability of spaces. This will be particularly important for</u> <u>visitors to the town unfamiliar with the local road system.</u> Map 5: SCAAP Public Transport shows the public transport network within Southend Central Area.	To emphasise the importance of quality signage as part of traffic management improvements	RPS Planning & Development (Mr Nick Laister) on behalf of Stockvale Group Rep. No. 2843
SA16	42	136	<ul> <li>Amend bullet point 1 of paragraph 136 as follows, and update numbering of all subsequent footnotes:         <ul> <li>ensure there is no net loss in car parking to the south of the Central Area (for the purposes of Policy DS5.2.b, these are the key visitor car parks<sup>[13]</sup> located within 10 minutes' walk of the shoreline and generally located south of the central railway line), and to maintain overall capacity at a level that supports the vitality and viability of the SCAAP area, and enables the delivery of relevant Opportunity Sites;</li> </ul> </li> <li><sup>13</sup> Key visitor car parks within 10 minutes' walk of the shoreline, as surveyed in the Car Parking Study (November 2016) and reviewed in Topic Paper 1: Parking and Access (March 2017), are comprised of: Eastern Esplanade (67 spaces), Alexandra Street (74 spaces), Fairheads (211 spaces), Seaway (478 spaces), Shorefield (125 spaces), The Royals Shopping Centre (426 spaces), Western Esplanade central (585 spaces), Western Esplanade east section (128 spaces), Clarence Road (126 spaces), Tylers (249 spaces), York Road (93 spaces).</li> </ul>	To provide further clarity on the key visitor car parks to which the policy applies.	RPS Planning & Development (Mr Nick Laister) on behalf of Stockvale Group Rep. No. 2849; Mr Michael Thwaites Rep. No.2534; Carter Jonas LLP (Matthew Hare) on behalf of Turnstone Southend Ltd Rep. No. 2625

Ref	Page	Paragraph / Policy	Suggested Amendment		Justification	In response to (reference)
			b. Ensure that there is no net loss in car parking <u>**</u> to the south of the Southene ** Key visitor car parks within 10 minutes' walk of the shoreline, as surveyed in the Ca (November 2016) and reviewed in Topic Paper 1: Parking and Access (March 2017), a Eastern Esplanade (67 spaces), Alexandra Street (74 spaces), Fairheads (211 spaces), S Shorefield (125 spaces), The Royals Shopping Centre (426 spaces), Western Esplanade spaces), Western Esplanade east section (128 spaces), Clarence Road (126 spaces), Ty York Road (93 spaces).	ar Parking Study are comprised of: Seaway (478 spaces), e central (585	further clarity on the key visitor car parks to which the policy applies.	Development (Mr Nick Laister) on behalf of Stockvale Group Rep. No. 2849; Mr Michael Thwaites Rep. No.2534; Carter Jonas LLP (Matthew Hare) on behalf of Turnstone Southend Ltd Rep. No. 2625
SA18	64	Policy PA4.3	Reference     Status*     of dwellings     deliver       pote     class	escale for very Other ential use ses A1, <u>A3</u>	To provide for consistency with policy provisions and appropriate definitions.	Indigo Planning (Helen Greenhalgh) on behalf of Valad Europe Ltd Rep. No. 2644
SA19	69	183	Amend last sentence of paragraph 183 as follows: It contains a fragmented area of office blocks, Southend Travel Centre (the Town Cent interchange), public surface level car parking at Tylers Avenue, and residential streets important surface level car park for shoppers and visitors to this part of the town.	To emphasise the importance of this site serving as a car park for the South Central Area.	RPS Planning & Development (Mr Nick Laister) on behalf of Stockvale Group Rep. No. 2861	
SA20	72	Central Seafront Policy Area: Aims	Add to Aims at end of paragraph 3, as follows: There will be seamless transition between the Central Seafront and the town of enhanced access points will create a network of routes that lead seamlessly to foreshore from surrounding areas. This will increase permeability and encoura functional links between the different policy areas, increasing footfall and opper contribute towards the local economy. <u>Car parking will be addressed within the</u> <u>approach to development, which combines with other objectives for the policy</u> <u>contributes to the vitality and viability of the central seafront area.</u>	To emphasise the importance of maintaining and enhancing car parking in this locality	RPS Planning & Development (Mr Nick Laister) on behalf of Stockvale Group Rep. No. 2863	

Ref	Page	Paragraph / Policy	Suggested Amendment	Justification	In response to (reference)
SA21	72	187	Amend paragraph as follows: The Central Seafront Policy Area, as defined on the Policies Map, is a thriving leisure and tourism area and with over 6 million day visitors a year, it is a significant economic asset to the town. The area's resort function will be maintained and enhanced through a co-ordinated programme of quality development and transport and environmental enhancement schemes. [create new paragraph and update numbering of subsequent paragraphs]: Although the Pier Lift, a landmark building (Policy DS3) has helped to improve access between the Central Seafront Policy Area and Town Centre, if access was more straightforward and more pronounced in other locations such as Opportunity Site CS1.2 Seaways, there may be a better exchange of visitors between the Central Seafront and Town Centre and their functions. Its regeneration and successful integration with the town centre	To emphasise the importance of day visitors to the local tourism economy.	Mr Michael Thwaites Rep. No.2534
SA22	73	191	<ul> <li>through improved and enhanced pedestrian links amongst other things, will therefore be key to increasing footfall and improving the areas vitality and viability.</li> <li>Amend paragraph as follows:</li> <li>In respect to leisure and tourism the Central Seafront draws in residents and visitors for a range of activities including use of the beach, water sports and other seafront attractions. Adventure Island is a major tourism asset to Southend, but its physical form tends to be inward looking and isolated from its urban context. It also obscures esplanade level views and routes to the sea. If redevelopment and expansion does occur options should be explored with the owners how changes within the site could simultaneously benefit the public realm around it by creating a more permeable boundary and incorporating active frontages to increase footfall around the site edges.</li> </ul>	To clarify that whilst permeability of the site is desirable it is not critical to the design objectives of this area.	Mr James Gibb Rep. No. 2527
SA23	73	195	Amend paragraph as follows: Seaways, <u>currently a surface level car park</u> , presents a major opportunity for mixed-use development, contributing to the leisure and cultural <u>and tourism</u> offer of Southend Central Area through the provision of uses such as restaurants and cinema, <u>as well as possibly a hotel or residential</u> , car parking, public open and green spaces, improved access and connectively through the creation of 'Spanish Steps' linking this opportunity site to the promenade of Marine Parade, <u>as well as possibly a hotel or residential</u> .	To emphasise the role the site plays in providing opportunities for improving the tourism offer in this locality and the importance of the site in providing for car parking provision to meet the needs	RPS Planning & Development (Mr Nick Laister) on behalf of Stockvale Group Rep. No.2864

Ref	Page	Paragraph / Policy	Suggested Amendment	Justification	In response to (reference)
				of the leisure and tourism functions of the area.	
SA24	74	Policy CS1.1.f	Amend Policy CS1.1.f as follows: f.seek to maintain foreshore views by restricting not normally permit development south of the sea wall where a proposal has the potential to adversely affect a European site or cause significant harm to a Site of Special Scientific Interest (SSSI), or adversely impact on foreshore views. Any proposed use will also have to be water compatible as defined in the Planning Practice Guidance;	To provide clarity in the wording to ensure sufficient protection is provided for the international, European and national designated sites in accordance with paragraph 118 of the NPPF.	Natural England (Mr Steve Roe) Rep. No. 2869
SA25	75	Policy CS1.3.d	Amend Policy CS1.3.d as follows: Use creative lighting and public art to strengthen identity and connectivity <u>. New lighting should be</u> <u>arranged as to avoid direct illumination of the foreshore or excessive glare when viewed from the</u> <u>foreshore</u> ;	To emphasise that new lighting should be arranged as to avoid direct illumination of the foreshore or excessive glare when viewed from the foreshore. This is to avoid potential impact on designated areas and the species they	Natural England (Mr Steve Roe) Rep. No. 2870

Ref	Page	Paragraph / Policy	Suggested Amendment	Justification	In response to (reference)
				contain, in accordance with paragraph 118 of the NPPF.	
SA26	75	Policy CS1.3.f	Amend Policy CS1.3.f as follows, and renumber subsequent criteria: f. provision of a more permeable boundary to Adventure Island to provide views in and through the site.	To clarify that whilst permeability of the site is desirable it is not critical to the design objectives of this area.	Mr James Gibb Rep. No. 2527
SA27	77	199	Amend paragraph as follows: The foreshore is designated for International, and European, National and Local sites for nature conservation. Particularly relevant to the Central Seafront Policy Area are Benfleet and Southend Marches (SPA, SSSI, and Ramsar site and Local Nature Reserve), which comprises the intertidal part of the Thames Estuary from Benfleet to Shoeburyness and cover the same land area within the SCAAP and wider Southend-on-Sea Borough.	To ensure consistency with NPPF	Natural England (Mr Steve Roe) Rep. No. 2874
SA28	77	200	Amend 3 <sup>rd</sup> sentence of paragraph as follows: All future activity and development will need to ensure that they do not adversely affect the interests of the nature conservation designations on the foreshore, giving appropriate weight to their importance as an international, European, national or locally designated sites.	To ensure consistency with NPPF	Natural England (Mr Steve Roe) Rep. No. 2874
SA29	78	205	Insert new paragraphs after paragraph 205, renumber subsequent paragraphs:Developments which adversely affect a site of national importance (SSSI) will not normally be permitted.In cases where an adverse effect on the special interest of the SSSI is considered to be likely, but thebenefits of the development are shown to clearly outweigh both the impacts on the special features ofthe site and any broader impact on the wider network of SSSI's, an exception may be made. Consultationwill be required with Natural England to ensure reasonable steps are taken to further the conservationand enhancement of the special interest features of the SSSI.Locally designated sites (local nature reserves and local wildlife sites), are non-statutory but have animportant role to place in meeting overall biodiversity targets and contributing to the public enjoyment ofnature conservation.	To ensure consistency with NPPF	Natural England (Mr Steve Roe) Rep. No. 2874
SA30	78	Policy CS2.1.b	Amend Policy CS2.1.b as follows: Not permit development proposals that will <u>result in significant harm to have an adverse impact, either</u> directly or indirectly, on the foreshore designations <u>that cannot be avoided</u> , <u>adequately mitigated</u> , or as a	To ensure consistency with NPPF	Natural England (Mr Steve Roe) Rep. No. 2874

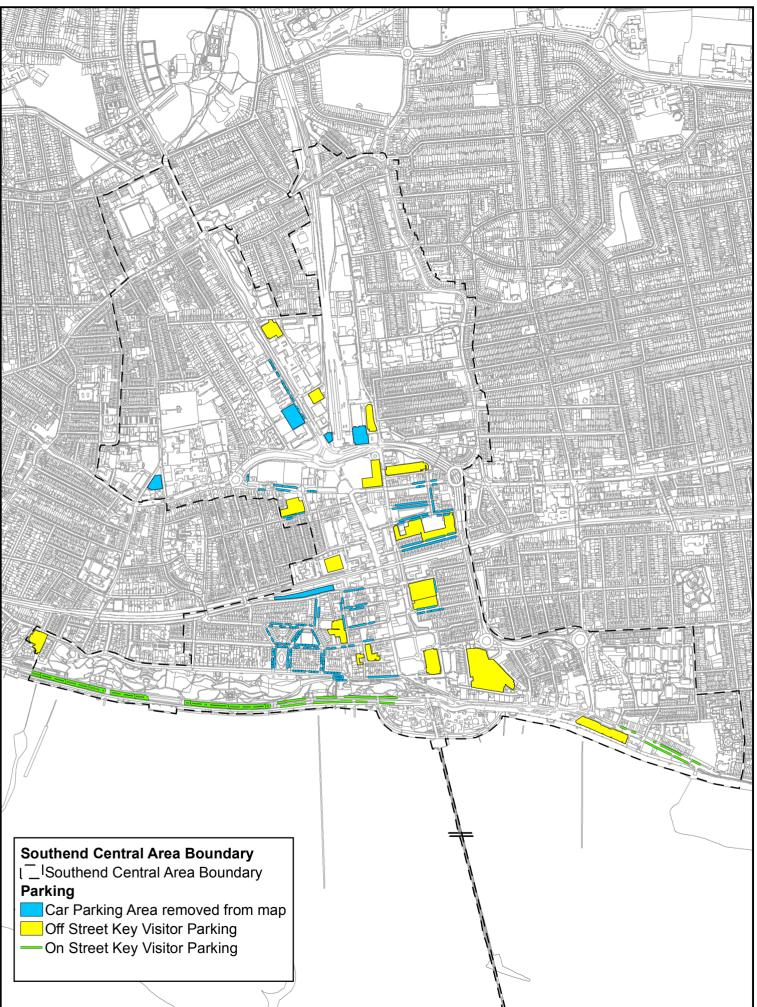
Ref	Page	Paragraph / Policy	Suggested Amendment	Justification	In response to (reference)
SA31	80	Policy CS3.2	Iast resort compensated for;         Amend Policy CS3.2 as follows:         2. Proposals for waterfront development within the Central Seafront Area and improved facilities will need to demonstrate that there will be no unacceptable impact upon navigation, biodiversity the	To clarify the objectives of this part of	Natural England (Mr Steve Roe) Rep. No. 2877
			<u>conservation objectives or features of Benfleet and Southend Marshes Special Protection Area, Ramsar</u> and SSSI, flood risk or the special character and designations of the area.	policy.	
SA32	86	Policy PA9.3.i.a	Amend policy as follows: a. have regard to all residential buildings on the opposite side of Sutton Road bordering the Opportunity Site and contribute positively to repairing the street scene and urban grain in this area;	To ensure any new development has regard to all residential buildings bordering the site.	Mr Paul Lowe Rep No. 2475
SA33	86	Policy PA9.3.ii	Amend policy as follows: ii. Within <b>Opportunity Site (PA9.2): Guildford Road</b> the Council will support the redevelopment of this site to achieve a replacement convenience store fronting Sutton Road that enhances the Secondary Shopping offer of this locality together with new residential accommodation. The façade of the current building fronting onto Sutton road must be retained and linked architecturally into any proposal. The scheme should also incorporate amenity open space, urban greening and sustainability measures. Site access will be via Guildford Road.	To provide consistency with the determination of development sites elsewhere in accordance with the Development Management DPD.	Pegasus Planning Group Ltd (Jonathon Rainey) On behalf of The Co- operative Group Rep. No. 2621 and Rep. No. 2623.
SA34	94	Implementatio n and Monitoring table: Policy DS5	Amend third column (Monitoring Indicators and Targets) DS5.1 as follows: DS5.1 Providing a level of publically available car parking provision to support the vitality and viability of the central area: <u>- keep car parking capacity, demand and traffic management provisions under review to ensure that this</u> <u>capacity remains at a level to support the vitality and viability of Southend Central Area.</u> – no net loss of permanent publically available car parking <u>*</u> south of the central railway line. As Core Strategy Policy CP3. As Development Management Policy DM15. *Key visitor car parks within 10 minutes' walk of the shoreline, as surveyed in the Car Parking Study, are comprised of: Eastern Esplanade (67 spaces), Alexandra Street (74 spaces), Fairheads (211 spaces), Seaway (478 spaces), Shorefield (125 spaces), The Royals Shopping Centre (426 spaces), Western Esplanade central (585 spaces), Western	To clarify and emphasise the need for effective monitoring of car parking provision to ensure that this adequately meets the needs of the Central	RPS Planning & Development (Mr Nick Laister) on behalf of Stockvale Group Rep. No. 2866

Ref	Page	Paragraph / Policy		Suggested Amendment							Justification	In response to (reference)
			Esplanade east section (128 spaces), Clarence Road (126 spaces), Tylers (249 spaces), York Road (93 spaces).							Seafront Area.		
SA35	109	Appendix 6	Amend Appendix 6	5 as follows	s:						Factual update	Southend
				Core Strateg y 2001 to 2021	Complet ed April 2001 to March 2016 (net)	Core Strategy (as adjusted 2016 to 2021)	Site Allocatio ns (net) to be delivered by 2021*	Other commitme nts to be delivered by 2021	Total New Dwellin gs	Difference from Core Strategy (adjusted 2014 to 2021)	to reflect AMR 2016.	Borough Council – factual update to reflect AMR 2016.
			SCAAP	2,474	1,087	1,387	1,732	434 <u>425</u>	<del>2,166</del> <u>2,157</u>	+779 <u>+770</u>		
			Local Authority Area excluding SCAAP	4,026	3,694	332	To be determin ed	<del>786</del> <u>780</u>	<del>786</del> <u>780</u>	+454 <u>+448</u>		
			All Borough (Total)	6,500	4,781	1,719	1,732	<del>1,220</del> 1,205	<del>2,952</del> 2,937	+ <del>1233</del> <u>+1,218</u>		



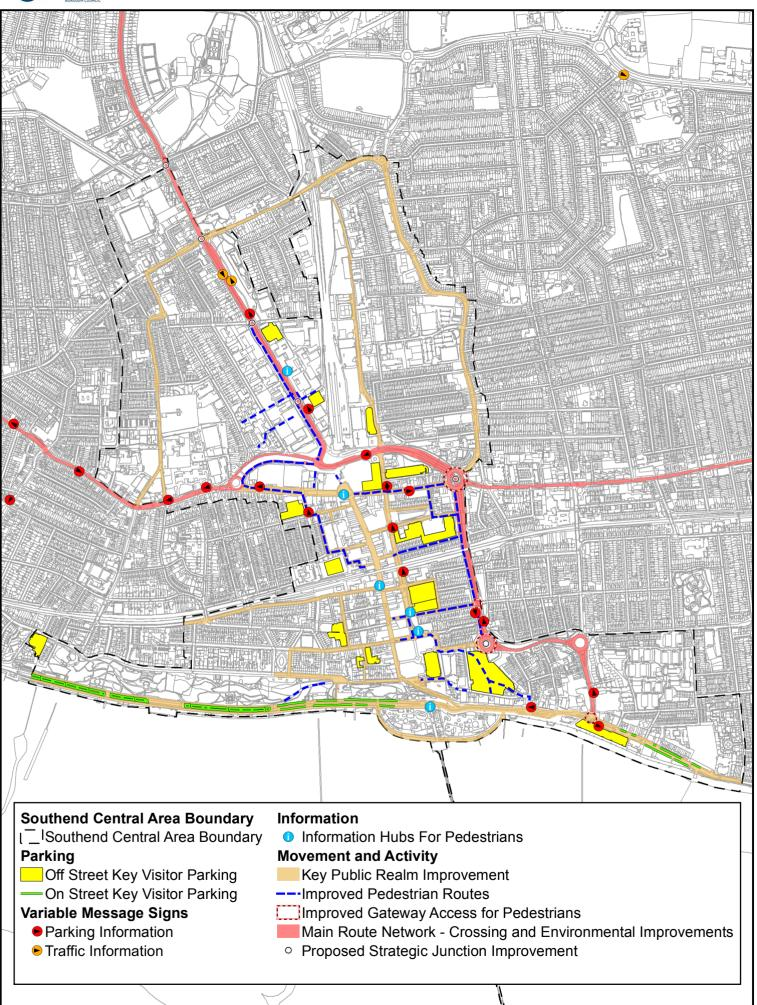


## Map depicting suggested amendments to Map 4 and 5 of the SCAAP



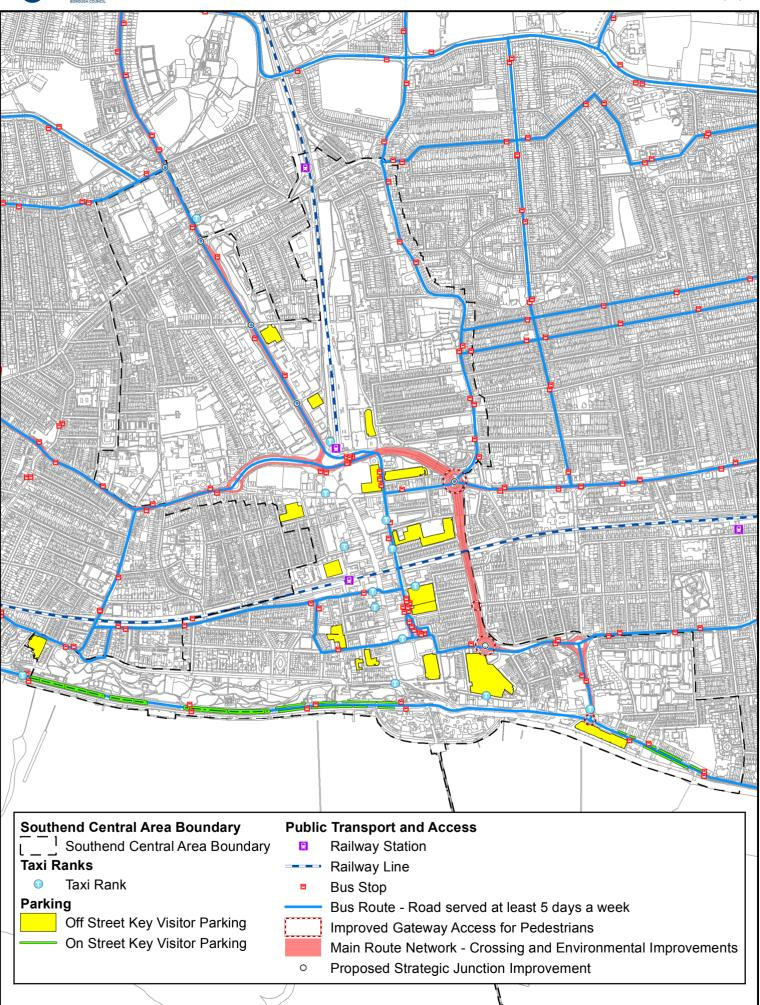


Map 4 - SCAAP Car Parking, Access & Public Realm





Map 5 - SCAAP Public Transport & Access



© Crown copyright and database rights 2016 Ordnance Survey 100019680